EBSA - Additional figures

Mahe, Alphonse and Amirantes Plateau




Figure 1. Arial photo of Alphonse (Courtesy of GIS Office, Seychelles)

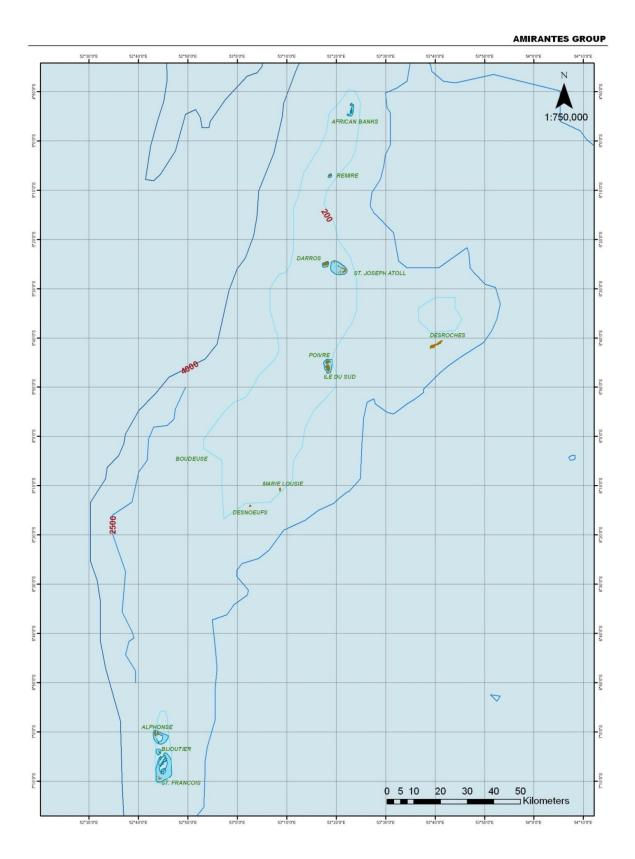


Figure 2. Map showing the Amirantes islands (Courtesy of GIS Office, Seychelles)

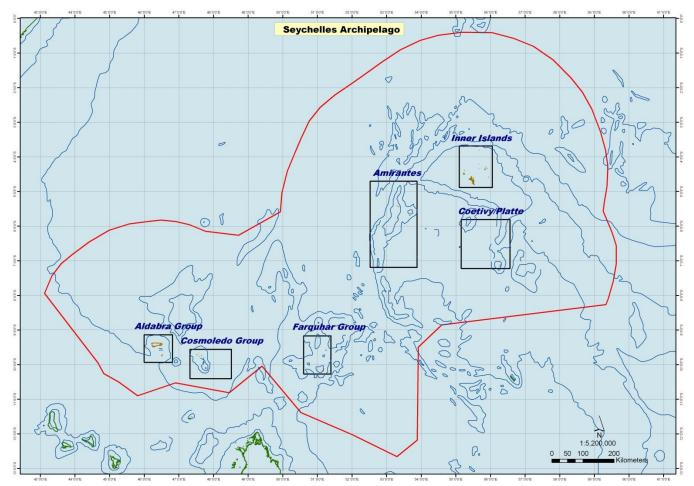


Figure 3. Map of the Seychelles Archipelago, showing the island groups, including the Mahe Plateau (inner islands) and the Amirantes Group, including Alphonse (Photo Courtesy of GIS Office, Republic of Seychelles)